



Resources Need to be Findable

Supporting different user communities

Brief Metadata is Sufficient

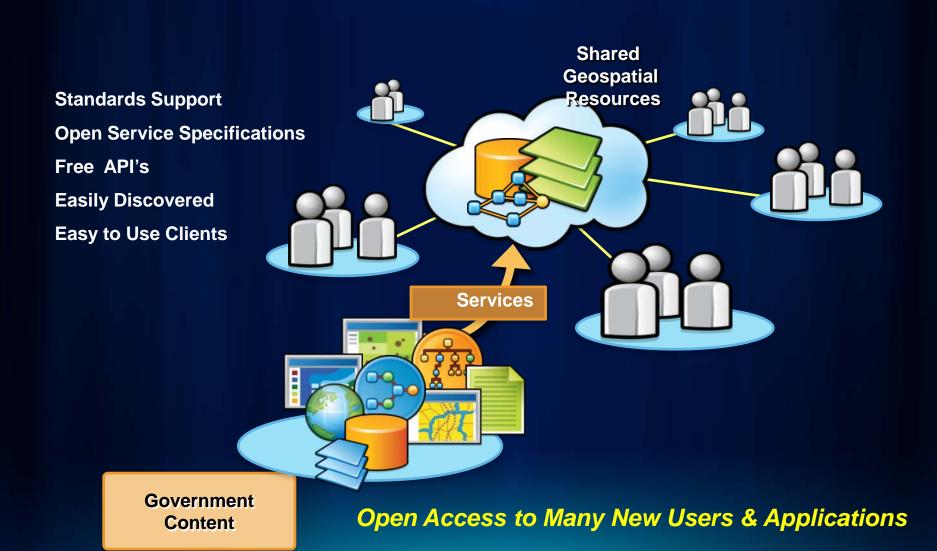
Tagging, Dublin Core, ...

Large User Community: General Users

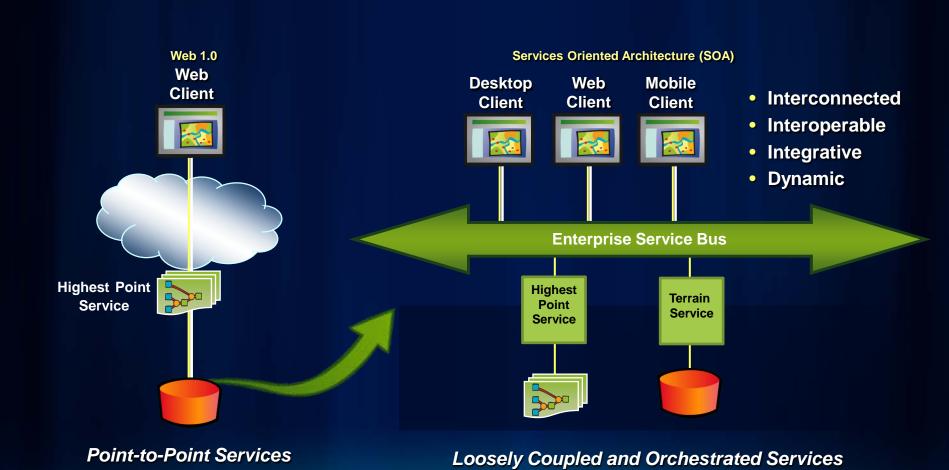
Verbose Metadata is Desired

ISO 19139, FGDC Metadata Profiles Limited User Community: GIS Specialist

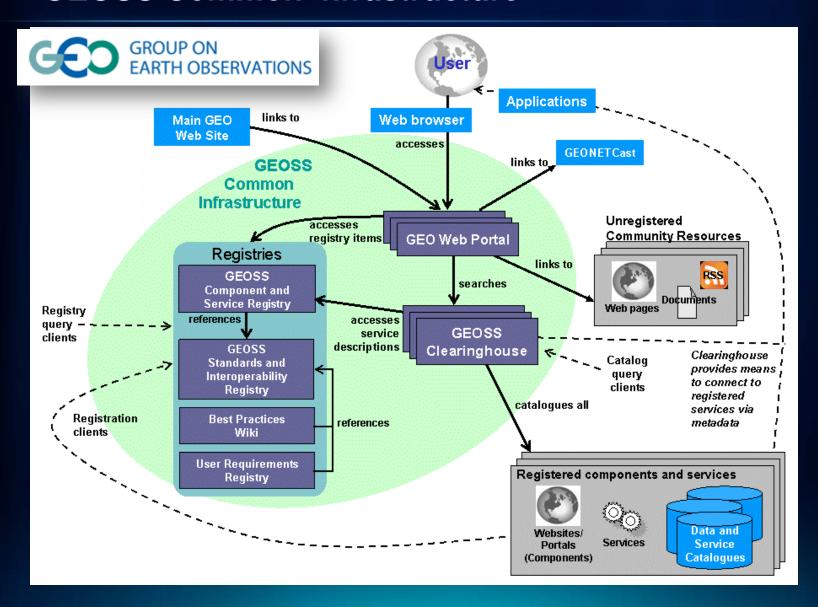
Moving from Data Sharing to Services Sharing



Moving From Application Silos to Platforms

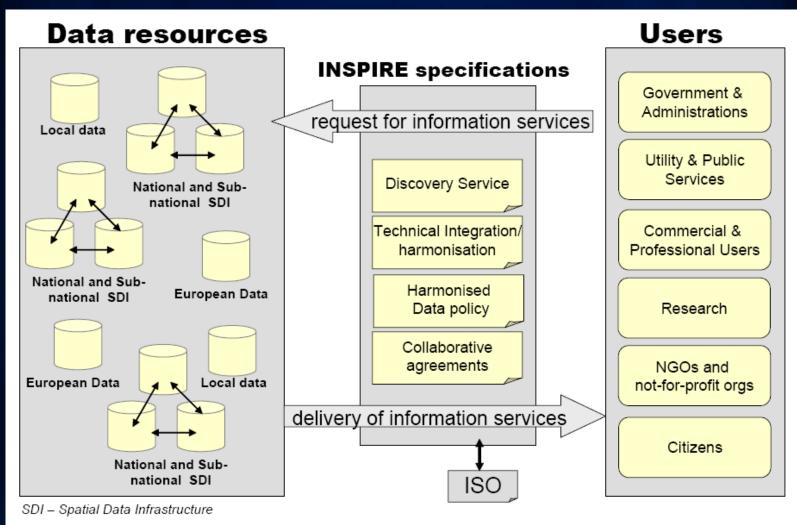


GEOSS Common Infrastructure



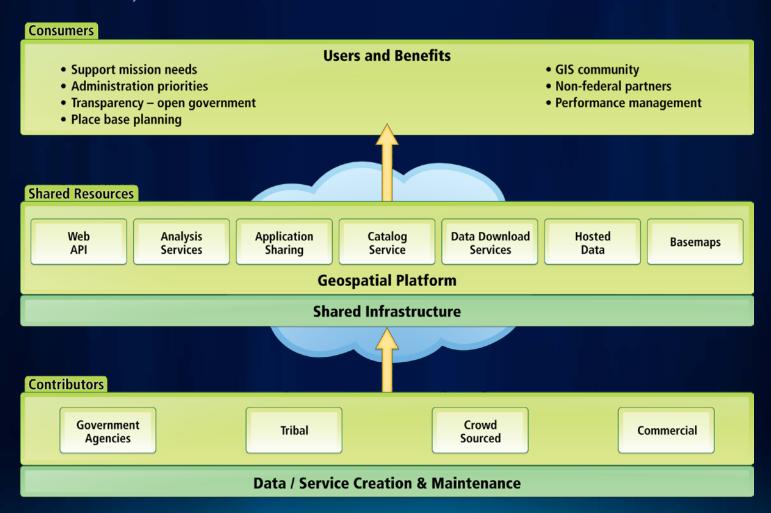






Geospatial Platform Connects Providers and Users

Contributors, Consumers and Shared Infrastructure/Services



Example – Data.gov

- Data.gov new initiative to transparent government
- Should Data.gov build yet another catalog for data?
- Geodata.gov and Data.gov collaborated
- Geodata.gov now supplies Data.gov with 385,000+ downloadable datasets through an OGC Web Service






Esri Geoportal Server

Enabling discovery and use of geospatial resources in heterogeneous environments

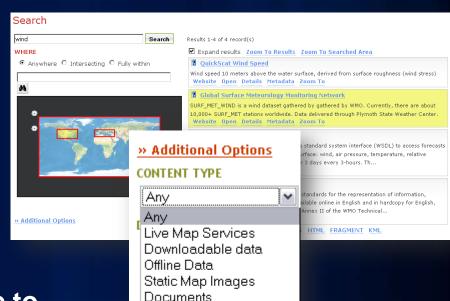
- Search and view geospatial resources
- Manage, publish, and store metadata
- View live map services



Use Case: "I want to find data ..."

Solution:

- Simple keyword Search
- Spatial search
- Federated Search
- Advanced options for experts
- Smart matching and ranking
- Thesaurus Service
- Search results are simple to understand... yet contain detail for power users



Applications

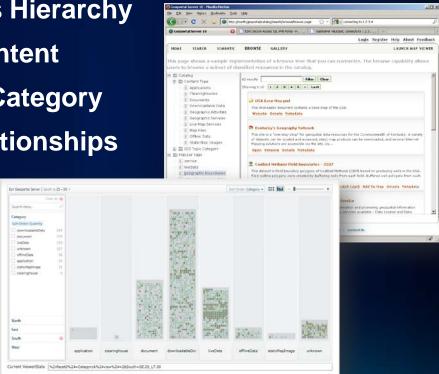
UnKnown

Geographic services Clearing Houses Map Files

Geographic Activities

Use Case: "I don't want to search though..."

- Analogous to Department Store
- Implementer Organizes Hierarchy
- Based on Metadata Content
- Filter/Paginate Within Category
- Classification and Relationships

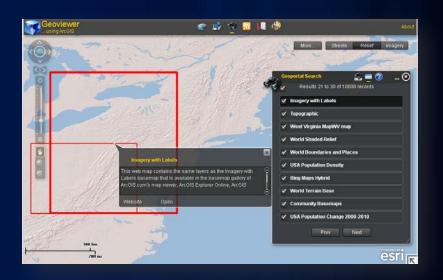


Use Case: "I want to make a map ..."

- Preview services:
 - ArcGIS Server Map Services
 - ArcIMS Image Services
 - OGC WMS, SOS
 - GeoRSS
 - KML

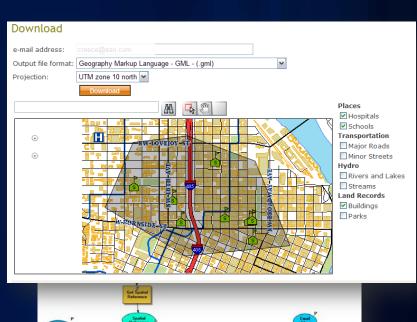


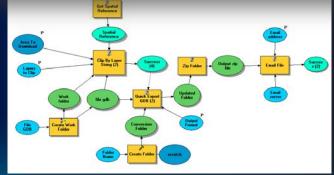
- JavaScript, Flex, Silverlight
- ArcGIS Desktop ArcMap
- ArcGIS Explorer
- Java ADF



Use Case: "I want to download data ..."

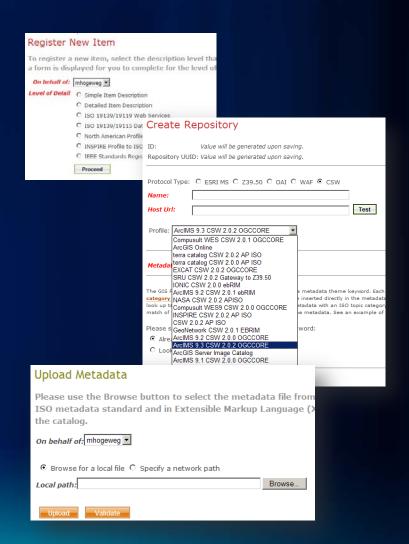
- Select area
- Select data
- Set options
- Deliver download link through email
- Based on Clip-Zip-Ship Service
- Extensible in Python





Use Case: "I want to share my resource..."

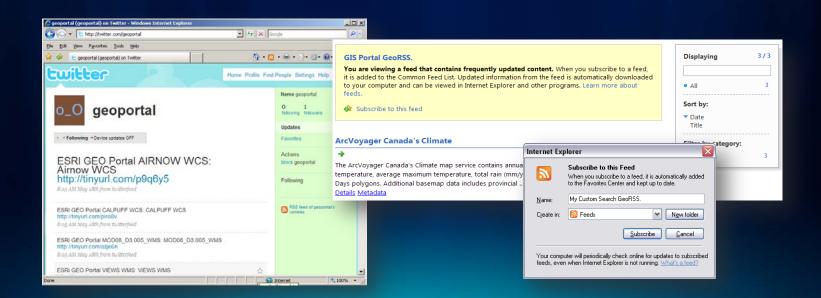
- Register Servers or Services
 Directly
- Create metadata online
- Upload metadata
- Register catalog service for harvesting
- Support metadata standards:
 - INSPIRE
 - North American Profile
 - Dublin Core
 - Configurable



Use Case: "Is new data is available...?"

See results through REST API: GEORSS ATOM HTML FRAGMENT KML

- User specifies search criteria
- Give user link to a GeoRSS feed
- User subscribes to GeoRSS feed



Use Case: "Is my resource is available...?"

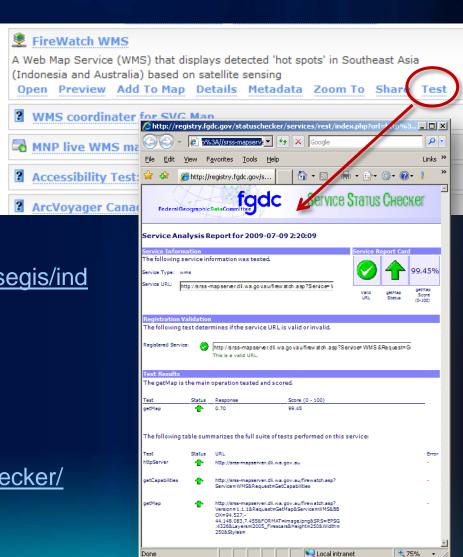
Solution:


- Monitor Services
- Verify Implementation
- Performance and Scalability:

http://resources.esri.com/enterprisegis/index.cfm?fa=performance.main

 FGDC Service Status Checker:

http://registry.fgdc.gov/statuschecker/





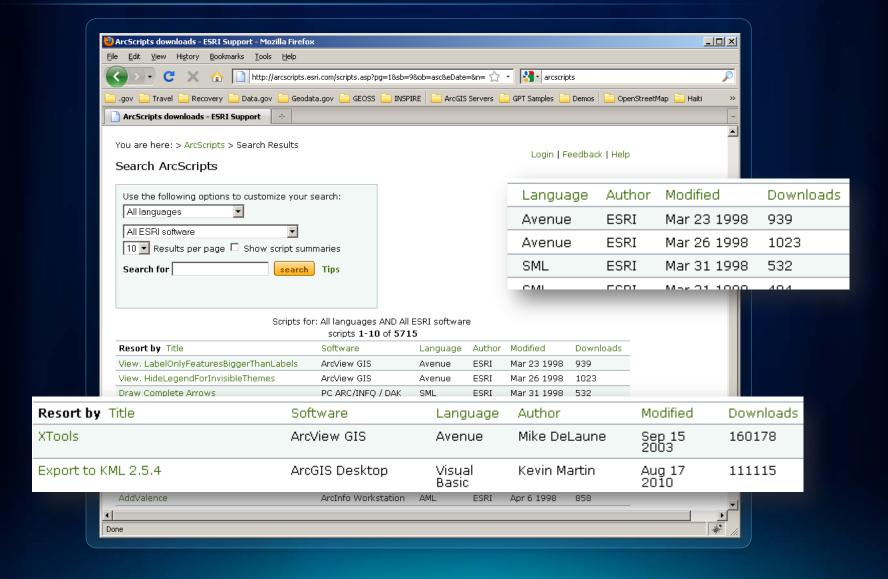


Esri Supports Open Source Software

The author, who claims creation of this work, expressly publishes it to the public domain. This work is free for the taking and cannot be appropriated by a single author even though it may be included in a copyrighted work. It may be freely used and redistributed and is provided "AS-IS" without warranty of any kind. No technical support is provided.

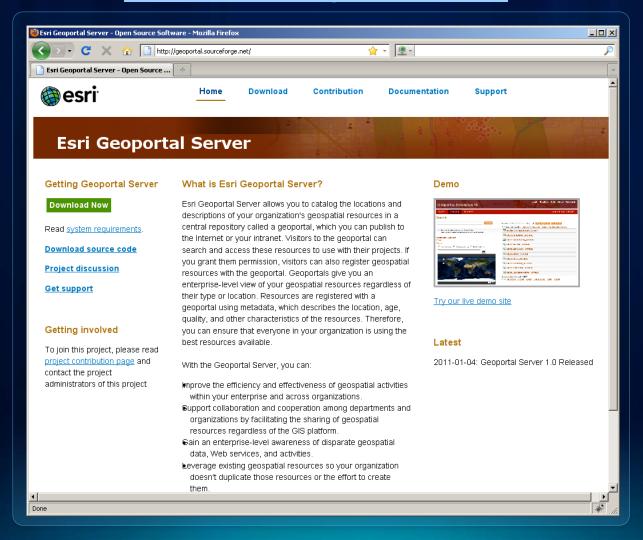


Esri Supports Open Source Software



Esri Geoportal Server

http://esriurl.com/geoportalserver



Esri Geoportal Server 1.0

New and Familiar

- Geoportal Extension is now Esri Geoportal Server
- Released under Apache 2.0 license
- Available on SourceForge
 - Code
 - Documentation
 - Releases
 - Community
- No requirement for ArcGIS Server
- Optional technical support from Esri
- http://esriurl.com/geoportalserver

Community Contributions Welcome



Development Plan Geoportal Server 2011

- Version 1.1 April
 - Enhanced ISO/INSPIRE metadata editor
- Version 1.1.1 June
 - Enhanced FGDC metadata editor and documentation
- Version 2.0
 - ArcGIS Portal integration
 - ebRIM, Feature Data Dictionary, Feature Catalog support
 - Simplify installation/upgrade
 - Enhanced WMTS, SOS, WPS support
 - OAI-PMH, Z39.50, and GeoSPARQL
 - Complete Wiki documentation
 - Upgrades to new underlying API

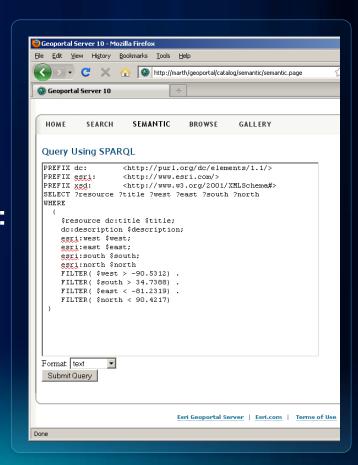


Enhanced Metadata Editor

- New Framework for Metadata Editors
- New Publishing Pipeline
 - Form Validation
 - Schema Validation
 - Schematron Validation
- Separate User Interface From Form Logic
- Edit Full Metadata
 - Repeatable sections and elements
 - Componentized Metadata Definition
- Extensible Through JavaScript
- Version 1.1 ISO/INSPIRE Metadata
- Version 1.1.1 FGDC Metadata

Linked Data - GeoSPARQL

- Driven by Open Government Initiatives:
 - Data.gov, Data.gov.uk
- Semantic Web Technologies:
 - Uniform Resource Identifiers
 - Resource Descriptor Framework
 - Ontologies
- Relationships Between Resources:
 - Linked Data
- Spatial Operators





Admin tools

A private, collaborative, geospatial content management system



Desktop

Local

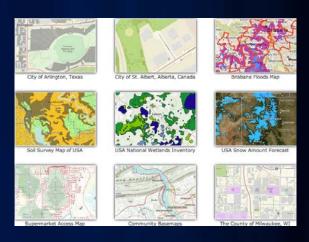
Sharing and collaboration

- Sharing
 - Embed in web page or blog
 - Links & social networks
 - Reuse & Leverage maps
- Collaboration via groups
 - Exchange content
 - Limit to specific community, project, or common activity
 - Private and public



Sharable items

- Maps
 - Web maps
 - Map, image, feature and globe services
 - Map & layer packages (.lpk), map templates (.mxd)
 - Coming soon: WMS, KML and CSV




Apps

- Web mobile and desktop
- Can include code samples

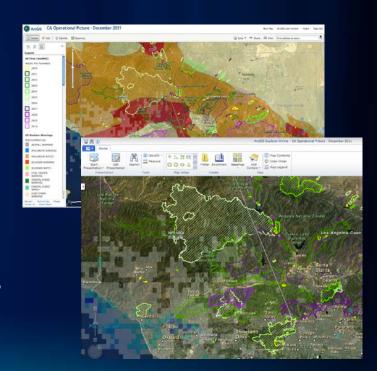
Tools

- Geocoding, Network analyst services
- Coming at ArcGIS 10.1 Analytic models



Map Viewers

- Integrated viewer and Explorer Online
- Integrated search
- Easily created mashups
 - Registered with the Portal, or
 - A named ArcGIS Server
- Tools for refining the map
 - Notes, Popups, Presentation tools
- Shared to clients (desktop, mobile, custom apps)



ArcGIS Portal or Geoportal Server?

Geoportal Server and ArcGIS Portal

- Search ArcGIS Portals from Geoportals
- Full Metadata with ArcGIS Portal Items
- Contribute Resources to ArcGIS Portals/ArcGIS.com
 - Transform Standards-based Metadata
 - Authenticate with ArcGIS Portal
 - Register Resource with ArcGIS Portal
- Future Plans:
 - Synchronize content between Geoportal and ArcGIS Portal
 - Related Items
 - Provide OGC CS-W Interface to ArcGIS Portal



ArcGIS Portal or Geoportal Server?

